

ISSN 1807-1929 Revista Brasileira de Engenharia Agrícola e Ambiental

Brazilian Journal of Agricultural and Environmental Engineering

v.29, n.1, e280446, 2025

Campina Grande, PB - http://www.agriambi.com.br - http://www.scielo.br/rbeaa

DOI: http://dx.doi.org/10.1590/1807-1929/agriambi.v29n1e280446

# A scientometric review of research on saprolite in Brazil from 1990 to 2022<sup>1</sup>

# Uma revisão cienciométrica da pesquisa sobre saprolito no Brasil de 1990 a 2020

Luis F. V. da Silva<sup>2\*</sup>, Fabrício de A. Pedron<sup>3</sup>, Jean C. B. dos Santos<sup>4</sup>, Antônio A. Pinto<sup>5</sup> & Antônio C. de Azevedo<sup>2</sup>

<sup>1</sup> Research developed at Universidade de São Paulo/Escola Superior de Agricultura "Luiz de Queiroz"/Departamento de Solos e Nutrição de Plantas, Piracicaba, SP, Brazil

<sup>2</sup> Universidade de São Paulo/Escola Superior de Agricultura "Luiz de Queiroz"/Departamento de Solos e Nutrição de Plantas, Piracicaba, SP, Brazil

<sup>3</sup> Universidade Federal de Santa Maria/Departamento de Solos, Santa Maria, RS, Brazil

<sup>4</sup> Universidade Federal Rural de Pernambuco/Departamento de Agronomia, Recife, PE, Brazil

<sup>5</sup> Universidade Estadual Paulista Júlio de Mesquita Filho/Departamento de Engenharia de Água e Solo, Jaboticabal, SP, Brazil

## HIGHLIGHTS:

The Brazilian Amazon Basin captures 25% of the Silicate C Sink but had the smallest number of saprolite papers. A total of 57.22% of the papers were published in the last decade. The main groups of saprolite research were "pedology", "geochemistry" and "landscape".

**ABSTRACT:** The consumption of atmospheric carbon dioxide by weathering buffers the greenhouse effect on Earth on a geological timescale. This mechanism is called the silicate carbon sink (SCS). Saprolite represents part of the weathering front of the Earth's mantle, but historically, it has not received much attention from geoscientists. On a global scale, Brazil is the largest contributor to the SCS and the fourth largest contributor to the number of saprolite publications. In this study, Brazilian scientific production on the subject from 1990 to 2022 was assessed, considering publications indexed in the Web of Science, SciELO and Scopus databases. One hundred-eighty scientific articles were retrieved. In the last decade, seven articles were published per year. Over the 32 years under consideration, the number of articles on saprolite has increased. Most of the studies were concentrated in the southeastern region of Brazil, where the state of Minas Gerais led in terms of the number of publications (28.49%). The main areas in which the articles were published were related to ecology, Earth, and marine; however, they were cited by several others, including the areas of health and politics. A comparison of the number of publications per basin and the size of the SCS showed that there were fewer studies from the Amazon Basin than from the Paraná Basin. In conclusion, the geographical frontier for the study of saprolite in the Brazilian territory is the Amazon River Basin, and the methodological frontier is related to fluid/gas dynamics and the role of microbes in weathering at depth.

Key words: isalterite, isoalterite, CiteSpace, science mapping, visual analytics

**RESUMO:** O consumo de dióxido de carbono atmosférico pelo intemperismo tampona o efeito estufa na Terra em escala de tempo geológica. Esse mecanismo é chamado de sumidouro de carbono de silicato (SCS). Saprolito representa parte da frente de intemperismo do manto terrestre, mas historicamente não recebeu muita atenção dos geocientistas. Em escala global, o Brasil é o maior contribuinte para o SCS e o quarto maior contribuinte em número de publicações sobre saprolito. Neste estudo, a produção científica brasileira sobre o assunto de 1990 a 2022 foi avaliada, considerando publicações indexadas nas bases de dados Web of Science, SciELO e Scopus. Foram recuperados cento e oitenta artigos científicos. Na última década, sete artigos foram publicados por ano. Ao longo dos 32 anos considerados, o número de artigos sobre saprolito aumentou. A maioria dos estudos foi concentrada na região sudeste do Brasil, onde o estado de Minas Gerais liderou em termos de número de publicações (28,49%). As principais áreas em que os artigos foram publicados estavam relacionadas à ecologia, Terra e marinha; no entanto, foram citados por várias outras, incluindo as áreas de saúde e política. Uma comparação do número de publicações por bacia e o tamanho do SCS mostrou que havia menos estudos da Bacia Amazônica do que da Bacia do Paraná. Em conclusão, a fronteira geográfica para o estudo do saprolito no território brasileiro é a Bacia do Rio Amazonas, e a fronteira metodológica está relacionada à dinâmica de fluídos/gases e ao papel dos micróbios no intemperismo em profundidade.

Palavras-chave: isalterita, isoalterita, CiteSpace, mapeamento científico, análises visuais

Ref. 280446 - Received 20 Dec, 2023
\* Corresponding author - E-mail: vieira.silva@usp.br
Accepted 16 Jul, 2024 • Published 29 Jul, 2024

Editors: Geovani Soares de Lima & Carlos Alberto Vieira de Azevedo

This is an open-access article distributed under the Creative Commons Attribution 4.0 International License.



Review

#### INTRODUCTION

Using scientometric analyses, it is possible to comprehend the progress of science in several fields (Souza et al., 2022; Tao et al., 2022). These analyses measure the contribution of publications in certain areas to evaluate the performance and influence of researchers, regions and research institutions (He et al., 2019; Akbari et al., 2020), in addition to evaluating the development of research areas (Lee et al., 2016).

Scientometrics has already been applied in the areas of soil health (Liu et al., 2020) and soil quality (Martini et al., 2020) and in the general context of soil science (Mokhnacheva et al., 2020). However, as the saprolitic zone is most likely the least known part of the critical zone, a scientometric study can identify consolidated areas and, by contrast, areas that need more research.

Saprolite is the material resulting from in situ isovolumetric weathering of the bedrock surface (Phillips et al., 2019; Silva et al., 2022), which develops between the solum (horizon A+B of the soil) and undisturbed rock. Saprolite performs several fundamental functions in the environment (Santos et al., 2022a), including carbon sequestration, by mechanisms such as the formation of pedogenic carbonates (Manning et al., 2013).

Brazil is the main country that consumes  $CO_2$  via the silicate carbon sink (SCS), accounting for 24.41% of the global total (Zhang et al., 2021; Xiong et al., 2022). This is because the distribution area of silicate rocks in the Amazon and Paraná River Basins is among the largest in the world and among the five largest basins in terms of the SCS (4.46 and 2.58 Tg/ year, respectively) (Zhang et al., 2021). This paper describes the scientific literature based on the number and content of published papers from 1990 to 2022, indexed in the Web of Science, SciELO and Scopus.

#### **MATERIAL AND METHODS**

The data used were obtained from three platforms: Web of Science Main Collection Clarivate Analytics (WOS) <https:// www.webofscience.com/wos/alldb/basic-search>, Elsevier SciVerse Scopus <https://www.scopus.com/search/form. uri?display=basic#basic> and Scientific Electronic Library Online (SciELO) <https://analytics.scielo.org/?journal=clean>. The three abovementioned platforms were chosen to expand the scope since some Brazilian journals are not indexed on the Web of Science. In addition, these platforms contain all bibliographic data on citations, journals, keywords and other resources that can be used in scientometric analyses.

The data were collected using a set of keywords ("SAPROLIT\*" OR "ISALTERIT\*" OR "ISOALTERIT\*") through the CAPES/MEC portal <http://www-periodicoscapes90gov-br.ez11.periodicos,capes.gov.br>. Using the asterisk (\*) for truncation, it was possible to retrieve articles with keywords in Portuguese, such as "saprolito", "saprolítico", and "saprólito", and in English, such as saprolite and/or saprolithology. The search field was limited to "Topics", including the fields referring to the title, abstract and keywords. Subsequently, the search was restricted only to research carried out in Brazil through the "Countries/Regions" tab. The search covered the period from January 1st, 1990, to June 30th, 2022, limited to scientific articles written in English and Portuguese. Publications in conferences, editorials, letters, meetings, books and book chapters, for example, were not considered.

A total of 406 articles were obtained from the three platforms mentioned above. The sequences were downloaded in ".txt" format. After this process, the articles were manually reviewed to identify duplicate entries, resulting in 180 records for the study sample in this paper. Since the databases do not provide data regarding research institutions, the 180 articles were manually verified to identify the place of research and the Brazilian state in which the first author holds a professional position. Some studies used samples collected in several states, which were counted and added to the research location data, totaling a final sample of 193 locations. The software used in the current study was CiteSpace, Version 6.1.R3, available for free at <https://citespace.podia.com/download>. CiteSpace is Java-based software developed by Dr. Chaomei Chen at the School of Information Science and Technology at Drexel University, USA. It allows researchers to explore and visualize emerging trends and fundamental changes in a certain focused field over time (Chen & Song, 2019; Chen, 2020).

For this study, the following variables were considered: i) number of publications over time, ii) number of articles published by state and iii) main research institution. These data were processed using RStudio software (R Core Team, 2016). CiteSpace (Chen, 2006) was used to create scientometric maps related to institutions, authors, country collaboration networks, journals, and double map overlays for journals and keywords. Through CiteSpace, it was possible to visually analyze trends and patterns in the scientific literature (Chen, 2014) based on mathematical and statistical methods (He et al., 2019).

The scientometric maps generated by CiteSpace are formed by links that connect to form nodes. Nodes can represent an author, a journal, a country, an institution, or keywords, among other choices of elements. Links describe the cocitation or cooccurrence between these nodes (Xie, 2015). The nodes are represented by a collection of rings in various colors, in which each color denotes the year a relationship was established. The closer to the node's center a relationship is, the older it is (Ouyang et al., 2018).

These nodes can be grouped together to form clusters. The homogeneity of these clusters can be evaluated through the silhouette coefficient (Eqs. 1 and 2) (Rousseeuw, 1987). This indicator is defined by the following equation:

$$S(i) = \{0, 1 - \frac{a(i)}{b(i), \text{if } a(i) < b(i)}, a(i) = b(i), \frac{b(i)}{a(i) - 1, \text{if } a(i) > b(i)}\}$$
(1)

where:

a(i) - the average distance of i from all other data within the same cluster;

b(i) is the smallest average distance of i from any other cluster for which i is not a member; and

S(i) is the silhouette coefficient ranging between [-1,1], as per Eq. 2.

$$-1 \le \mathbf{s}(\mathbf{i}) \le 1 \tag{2}$$

The value of a cluster silhouette (S) measures its configuration quality. It varies between [-1,1]. When the value is high, the cluster can be considered internally consistent and distinct from other clusters (Chen, 2014). Finally, the modularity index (Q) of the analysis was extracted, which indicates the extent to which the network is divisible into modules (Aryadoust et al., 2019). The value of Q ranges between [-1,1]. High values indicate that the clusters within the network are easily separable.

#### **RESULTS AND DISCUSSION**

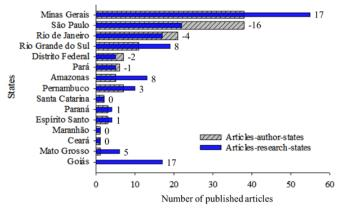
Brazil has the fourth-highest number of publications on saprolite, after the United States, France and Australia (Silva et al., 2022). There was significant variation in the number of publications on saprolite in the considered time window, with the greatest number of publications occurring in 2021 (with 20 articles) and the lowest number occurring in 1990, 1993, and 1994, in which no articles were found in 1994 (Figure 1).

Although the search covered 32 years spanning from 1990 to 2022, the first two articles were published in 1991. Both studies examined the changes in saprolite to clarify the origin of Belterra clay in northern Brazil (Truckenbrodt et al., 1991) and the formation of iron duricrust with gold in central Brazil (Oliveira & Campos, 1991). During the 1990s, 13 out of 180 articles (7.22%) were published. The small number of publications in this decade followed the worldwide trend found by Silva et al. (2022) in the same period. During this time, solum was the focus of most research, whereas saprolite was generally neglected (Brevik & Miller, 2015). In Brazil, the community of researchers who studied saprolite was very small.

Between 2000 and 2010, 58 of 180 articles were published (32.22%), and between 2011 and 2020, 74 of 180 articles (41.11%) were published. On average, 5 articles were published per year from 2000 to 2010, and 7 articles were published per year from 2011 to 2022 (Figure 1). This increase is known to be associated with the significance of saprolite in ecological and hydrological studies (Drahota et al., 2018; Nan et al., 2020).

By June 30th, 2022, 15 of 180 articles (8.33%) had been published. Considering the number of articles that had been published thus far, it was expected that by December 31, 2022, the number of articles should have exceeded 2021 (20 of 180 articles; 11.11%) (Figure 1). The significant increase in publications can be justified by the growing interest in the subject, aiming at understanding the genesis, evolution and dynamics of this underground zone (Santos et al., 2022b).

Connections were analyzed between the host state of the institution to which the researcher belonged (articles-author-state) and the state where the research was conducted (articles-research-state, Figure 2). The ratio between these two indices (articles-research-state and articles-author-state) indicated that for the states with ratios higher than 1.00 (Amazonas, index of 2.60; Rio Grande do Sul, 1.73; Minas Gerais, 1.45; Mato Grosso, 6.00; Pernambuco, 1.43; Paraná, 1.33; Espírito Santo, 1.33; Santa Catarina, 1.00; Ceará, 1.00; and Maranhão, 1.00), there was a predominance of researchers who carried out their studies on saprolite located in their own state. The states that had indices lower than 1.00 (Pará, 0.83; Rio de Janeiro, 0.81; Distrito Federal, 0.71; São Paulo, 0.58 and Goiás,



**Figure 2.** Comparison between the number of articles published by corresponding authors belonging to institutes located in a state (articles-author-state) (gray bar) and the number of articles published in the state where the research was conducted (articles-research-state) (blue bar). In cases where the blue bar is greater than the gray bar, researchers studied saprolite located in the same state where the institute was located. Otherwise (gray bars greater than blue), the institute where the research was performed was not the same as where the saprolite was located

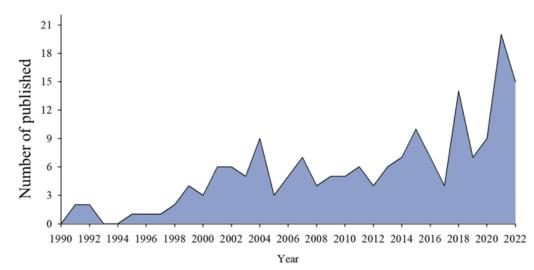


Figure 1. Visualization of scientific productions, distributed annually from 1990 to 2022

0.00) indicated that the published research was performed by resident researchers working on saprolite from another Brazilian state.

In the case of Goiás, all studies on saprolite were carried out by researchers from institutes in other states. The number of articles published by authors from institutes in São Paulo ranked first, along with Minas Gerais. However, São Paulo had the lowest ratio of articles-research-state/articles-authorstate because these researchers carried out many studies on saprolites located in other states, emphasizing the importance of partnerships between researchers. The territory of the Amazonas, Pará and Mato Grosso states comprises 43.74% (IBGE, 2022) of the Brazilian surface area. However, those states had a small number of studies, indicating that the number of studies on saprolite was not linearly linked to territorial areas (Oliveira & Campos, 1991; Truckenbrodt et al., 1991; Horbe & Costa, 1997; Costa & Moraes, 1998; Horbe & Costa, 1999; Galarza & Macambira, 2002; Apoitia et al., 2004; Costa et al., 2004; Horbe et al., 2004; Nascimento et al., 2004; Oliveira & Larizzatti, 2005; Cornelius et al., 2007; Horbe et al., 2007; Larizzatti et al., 2008; Horbe & Anand, 2011; Novaes Filho, 2012; Agnoletto & Leite, 2015; Zenero et al., 2016; Prosdocimi et al., 2019; Mathian et al., 2020; Silva & Costa, 2020; Merdy et al., 2021; Negrão & Costa, 2021; Peixoto et al., 2021).

Figure 3 shows the geographic distribution of the research sites. Seven of the 180 identified articles used saprolite samples from different states of Brazil (Melo et al., 2001, 2002; Vasconcelos & Carmo, 2018; Santos et al., 2019a; Peixoto et al., 2021; Conceição et al., 2022; Santana & Botelho, 2022). The main hydrographic basins of Brazil are also presented in Figure 3 (Resolution n° 32 of the National Council of Water Resources, of October 15, 2003, CNRH, 2003). The limits of these river basins are delimited by differences in the country's ecosystems, as well as economic, social and cultural characteristics (Porto & Porto, 2008).

In the last 32 years (1990-2022), no studies on saprolite have been carried out in the states of Acre, Alagoas, Amapá, Rio Grande do Norte and Sergipe. Most of the studies were concentrated in the southeastern region (98 of 193 locations; 50.77%), with the largest number in the state of Minas Gerais (55 of 193 locations; 28.49%). The significant number of papers may be associated with the fact that the state of Minas Gerais is internationally recognized for the abundance of its geological resources, mainly iron ore and gold reserves (Silva, 2007).

Although Figure 3 shows the studies that were carried out in Brazilian states, it is not possible to know for sure which river basin each study was conducted. However, some states are located in a single basin, such as Rio de Janeiro, Tocantins, Rio Grande do Norte, Paraíba, Roraima, Acre, Amazonas, Rondônia and Amapá (the Southeast Atlantic, Tocantins-Araguaia, Eastern Northeast Atlantic and Amazon, respectively). Among these, Rio de Janeiro had the highest number of studies (17 of 193 locations; 8.81%).

The area occupied by silicate rocks in the Amazon and Paraná River Basins is among the 10 largest in the world (220.75 and  $132.0 \times 10^4$  km<sup>2</sup>, respectively) (Zhang et al., 2021). The Amazon Basin constitutes nearly a quarter of the planet's silicate carbon sink (SCS) (21.80 Tg/year). On the other hand, the Paraná Basin sequesters on average 2.58 Tg/year, second only to the Amazon Basin and the Zaire Basin in Africa. This result highlights the great lack of publications in the most



The different colors in the legend represent the hydrographic basins of Brazil **Figure 3.** Number of articles published by Brazilian state

important river basins and, by extension, the greater number of SCSs on the planet. According to Figure 3, there were fewer studies on the Amazon River Basin than on the Paraná Basin. In this sense, advancing the characterization of the saprolite zone in these areas is essential since Brazil provides an advantageous environment for the weathering of silicate rocks (Xiong et al., 2022).

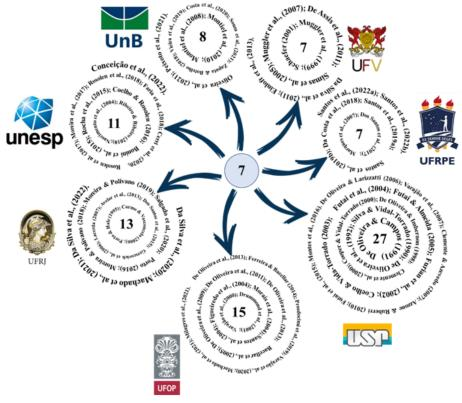
The seven main saprolite research institutions are listed in Figure 4. They were classified by the number of studies (center of the circles) on saprolite between 1990 and 2022, with emphasis on the authors (the circle rings) of the respective published articles. Among these, 43.67% of the articles were from two institutions in the state of São Paulo, followed by Minas Gerais (25.28%, two institutions), Rio de Janeiro (14.94%, one institution), and Distrito Federal and Pernambuco, both with only one institution (8.04%). All the institutions are public, and among them, three are maintained by state universities (USP and UNESP) and four are Federal Universities (UFOP, UFRJ, UFV, UNB and UFRPE).

The institutions generally correspond to field research locations. According to the data presented in Figure 2, Minas Gerais was the main state with the highest number of published articles (considering the institute of the corresponding author), along with the state of São Paulo. Figure 4 shows that the largest number of articles published came from institutions in the state of São Paulo (USP and UNESP; 38 articles). In this case, Minas Gerais changed its position when ranking the published articles with the scientific production of institutions. Several components can contribute to this phenomenon. Among them are each state investment in research (through research foundations or FAPs). For example, some FAPs allow funds to be applied to research projects conducted in other states, provided that the main researcher of the project belongs to an institution of the same state as that foundation. Other components are coauthorships, guidelines, and co-orientations.

The largest number of articles were published in Rio de Janeiro, and most of the articles were published by researchers from the UFRJ (13 out of 21 articles [61.90%]). According to the corresponding author, seven articles were published in the state of Pernambuco and the Federal District (Figure 2), which corresponds to the number of articles published by UFRPE and UNB.

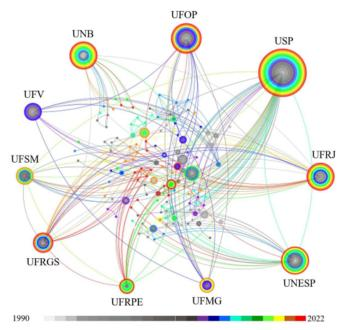
Figure 5 further explores the partnerships between researchers, showing the network among institutions between 1990 and 2022 and highlighting the top 10 institutions. Each institution is represented by a node, and these nodes are represented by a series of rings in different colors. Each color represents the year of collaboration, and the thickness of the node is proportional to the number of partnerships. The colors of the links connecting the nodes represent the year of collaboration established between institutions.

All featured institutions began their saprolite research/ partnerships in the 1990s, since the center of the nodes has a light grayish color (see color scale at the bottom of the graph). The same reasoning applies to the external part of the node for all institutions that have conducted research on saprolite in recent years, except for the UFV, UFSM and UFMG (these institutions lack a red outer ring). Partnerships between institutions are represented by links, in which each color represents the year in which the partnership was established.



Number of studies (center of circle) and authors (ring of circle) related to saprolite

**Figure 4.** Top 7 institutions with the greatest number of saprolite publications: UFV: Federal University of Viçosa; UFRPE: Rural Federal University of Pernambuco; USP: University of São Paulo; UFOP: Federal University of Ouro Preto; UFRJ: Federal University of Rio de Janeiro; UNESP: São Paulo State University "Júlio de Mesquita Filho"; and UNB: University of Brasília



(Color figure online). Source: CiteSpace - Own elaboration

Figure 5. Scientometric map of institution co-occurrence

The scientometric map displays links of varying colors, showing that Brazilian researchers have maintained partnerships over the 32-year span covered by the present study.

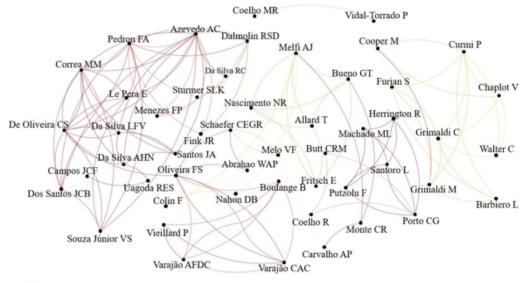
In the coauthorship map (Figure 6), each circle represents an author, and the links between two circles represent the collaboration between the authors, complementing the partnership between institutions presented in Figure 2.

The size of the network between authors depends on the number of articles published and the line of action on saprolite-related topics. Authors with many articles have a large number of coauthorship relationships. The two main groups of coauthors consisted of 15 researchers—Azevedo AC, Correa MM, Silva AHN, Silva LFV, Silva RC, Dalmolin RSD, Oliveira CS, Santos JCB, Fink JR, Le Pera E, Menezes FP, Pedron FA, Santos JA, Souza Júnior VS and Sturmer SLK—and another of 8 authors—Curmi P, Barbiero L, Chaplot V, Cooper M, Furian S, Grimaldi C, Grimaldi M, and Walter C (Figure 6). The group formed in the center of the network exhibited intricate connections, with Melfi AJ and Oliveira FS having the greatest collaboration. Only one group was formed by two authors (Coelho & Vidal-Torrado, 2003), which may be associated with a more specific line of study on saprolites. Most of the authors who are presented in this network are affiliated with the institutions presented in Figure 4.

Figure 7 shows the top 20 authors who had citation bursts in their documents during the 1990-2022 time span. In Figure 7, it is possible to identify the manuscripts that received attention from the scientific community, which occurred in the interval identified by the red line overlaid on the blue line (Shi & Yin, 2021; Ahmad et al., 2021).

The burst value was between 1.33 and 2.78, and the duration times were relatively short, except for three authors, Horbe AMC, Melfi AJ and Schaefer CEGR, who remained for a long period (10, 8 and 8 years, respectively). It is also noted that groups of authors had citation bursts in specific periods, mainly after 2011; for example, Boulange B, Oliveira FS, Varajão AFDC and Varajão CAC from 2011 to 2014. Among the 20 authors, 17 were Brazilian researchers. This group was composed mostly of agronomists (Azevedo AC, Correa MM, Dalmolin RSD, Santos JCB, Melo VF, Pedron FA, Schaefer CEGR and Vidal-Torrado P; 47.05%), followed by geologists (Costa ML, Oliveira SMB, Horbe AMC, Melfi AJ, Porto CG, Varajão AFDC and Varajão CAC; 41.17%) and geographers (Bueno GT and Oliveira FS; 5.88%).

Table 1 shows the 10 most cited articles and corresponding authors during the 1990-2022 time window. The saprolite topic is quite broad and has been used in several areas, with several different concepts (Ehlen, 2005). Thus, while the titles of the most referenced publications suggest a variety of methodologies and applications, the pedological approach dominates. For example, among the 5 most cited articles, 3 were published in journals that have the word "soil" in the title. It is also clear that all the articles were published in non-Brazilian journals. However, it is inferred that the "service life" of the articles was approximately 20 years, as was the effect of time



Source: CiteSpace - Own elaboration **Figure 6.** Scientometric map of coauthoring

Authors	Year	Strength	Begin	End	1990-2022
De Oliveira SMB	1991	1.34	1991	1992	
Melfi AJ	1991	2.42	1992	2000	
Porto CG	1991	1.36	1995	1996	
Hale M	1991	1.36	1995	1996	
Horbe AMC	1991	1.57	1997	2007	
Da Costa ML	1991	1.33	1998	1999	
Vidal-Torrado P	1991	1.72	2000	2003	
Melo VF	1991	1.76	2001	2003	
Schaefer CEGR	1991	1.46	2001	2009	
Pedron FA	1991	2.35	2009	2012	
Dalmolin RSD	1991	1.97	2009	2012	
Boulange B	1991	2.04	2011	2014	
De Oliveira FS	1991	1.67	2011	2014	
Varajão AFDC	1991	1.67	2011	2014	
Varajão CAC	1991	1.34	2011	2014	
Dos Santos JCB	1991	2.78	2017	2019	
Correa MM	1991	2.21	2017	2019	
Le Pera E	1991	1.66	2017	2019	
Azevedo AC	1991	1.63	2017	2019	
Bueno GT	1991	1.51	2017	2021	

(Color figure online). Source: CiteSpace - own elaboration

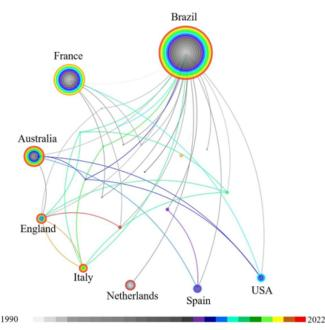
Figure 7. Top 20 authors and their citation bursts

Table 1. Main articles ordered by number of citations, according to ResearchGate
--

Ranking	Articles	Journal	Authors/Year	Citations	DOI
1	Chemical and mineralogical properties of kaolinite-rich Brazilian soils	Soil Science Society of America Journal	Melo et al. (2001)	158	10.2136/sssaj2001.6541324x
2	Brazilian Latosols and their B horizon microstructure as long- term biotic constructs	Australian Journal of Soil Research	Schaefer (2001)	156	10.1071/SR00093
3	(U/Th)/He geochronology of goethite and the origin and evolution of cangas	Geochimica et Cosmochimica Acta	Monteiro et al. (2014)	98	10.1016/j.gca.2014.01.036
4	Spatial variability of soil hydraulic conductivity along a tropical rainforest catena	Geoderma	Sobieraj et al. (2002)	95	10.1016/S00167061(02)00122-2
5	Podzolization as a deferralitization process: A study of an Acrisol-Podzol sequence derived from Paleozoic sandstones in the northern upper Amazon Basin	European Journal of Soil Science	Nascimento et al. (2004)	88	10.1111/j.13652389.2004.00616x
6	Landslide initiation in saprolite and colluvium in southern Brazil: Field and laboratory observations	Geomorphology	Lacerda (2007)	88	10.1016/j.geomorph.2006.03.037
7	Effects of lime on permeability and compressibility of two tropical residual soils	Journal of Environmental Engineering	Galvão et al. (2004)	75	10.1061/(ASCE)0733 (2004)130:8(881)
8	Nickel isotope fractionation during tropical weathering of ultramafic rocks	Chemical Geology	Ratié et al. (2015)	75	10.1016/j.chemgeo.2015.02.039
9	Controlling factors of gullying in the Maracujá Catchment, southeastern Brazil	Earth Surface Processes	Bacellar et al. (2005)	75	10.1002/esp.1193
10	Lateritic nickel deposits of Brazil	Mineralium Deposita	Oliveira et al. (1992)	72	10.1007/BF00197099

on the accumulation of citations, because of the 10 most cited articles, only 2 were published after 2010.

Brazilian researchers collaborated in studies on saprolite with researchers from institutions in 22 countries. Figure 8



(Color figure online). Source: CiteSpace - Own elaboration

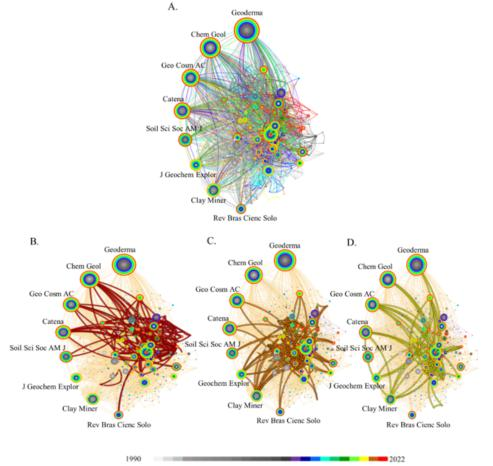
**Figure 8.** Scientometric map of network collaboration with other countries

shows these collaborations, with an emphasis on the main countries.

Within the period considered in this survey (1990-2022), the oldest international partnerships began in the 1990s with France, followed by Australia, the Netherlands, Spain and the USA. This can be attested through the link coming from the center of the node of each country. Figure 8 shows that researchers from Brazil are currently collaborating with Australia, England, Italy and the Netherlands (the outer ring in red indicates collaborative publications in 2022).

Figure 9A shows the most representative journals of the cocitation network, especially in the last three years. Here, each journal is represented by a node. These nodes are represented by a series of rings in different colors that represent the year of citation. Finally, their thickness is proportional to the number of citations in a given period. The color of the links connecting the nodes represents the year in which it was cited. Among the 8 journals highlighted below, 4 (Geoderma, Chem Geol, Geo Cosm AC and Soil Sci Soc AM J) were among the top 10 with the greatest number of citations between 1990 and 2022 (Table 1).

As shown in Figure 9, there are a wide variety of cocited journals involved in saprolite research. Those highlighted in the present diverse scopes, journals with an interdisciplinary nature (Catena, Soil Sci Soc AM J and Clay Miner), were cited with high frequency in the last three years, except for Clay Miner in 2022 (Figure 9B). The journals focused on publishing



(Color figure online). Source: CiteSpace - Own elaboration

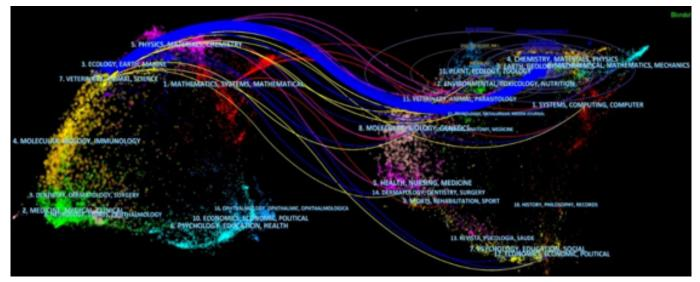
**Figure 9.** (A) Scientific journals with the most-cited publications on saprolite (1990-2022); highlighting the years 2022 (B); 2021 (C) and 2020 (D)

research on soil science (Geoderma and Rev Bras Cienc Solo) showed a reduction in the number of citations in the last three years (Figure 9B and C - Geoderma; Figure 9D - Rev Bras Cienc Solo), despite the high citation numbers that Geoderma has accumulated in the last thirty-two years. The journals with a geochemical scope (Chem Geol, J Geochem Explor and Geo Cosm AC) had citations with varying frequencies.

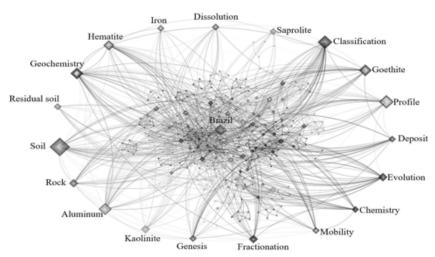
Figure 10 is an overlay of maps of research articles on saprolite, isalterite, and isoalterite between 1990 and 2022. The overlay of maps detects the most productive disciplines that conduct focused research and the fundamental principles of this domain (Hu et al., 2022; Song et al., 2022). The nodes on the left represent the citing journals (knowledge carriers), and those on the right represent the cited ones (knowledge bases). The curve between two nodes indicates the relationship between the citations, and the strength of the curves (after the weight of the z score) is based on the number of citations (the thicker the line is, the greater the number of citations). In addition, the software builds ovals into the maps, which indicate clusters of highly active and cited journals. The size of these ovals is proportional to the number of publications that cite the cited journals (Chen & Leydesdorff, 2014). The map overlay revealed that the papers with the key words "saprolite", "Isalterite" and "isoalterite" were mainly published in journals in the "Ecology, Earth, Marine" area (Figure 10). The connection curve (blue line) represents the papers that were cited in papers published in journals in the "Earth, Geology, Mathematical" and "Chemistry, Materials, Physics" areas. This can be interpreted as the "Ecology, Earth, Marine" area being the intellectual base for the other areas, with Z = 5,14. The Z index normalizes the citation frequency among different areas (Han et al., 2023). The Z value of this curve expresses a robust knowledge flow among these areas (Zhang et al., 2023).

The ovals highlighted on the right side of Figure 10 show the same sequence as the scientific journals shown in Figure 9. Based on these findings, the research area for this topic is interdisciplinary in character, owing to the varied scopes of the journals in which the path is inserted. In addition, despite knowledge areas such as "Economics, Political", "Psychology, Education", "Dermatology, Dentistry" and "Molecular, Biology" cited in journals from "Ecology, Earth, Marine", they did not have a score in the Z index.

The present study also identified the most cited keywords in articles about saprolite (Figure 11). Keywords carry the



(Color figure online). Source: CiteSpace - Own elaboration **Figure 10.** Overlay of double maps on saprolite, isalterite and isoalterite



(Color figure online). Source: CiteSpace - Own elaboration

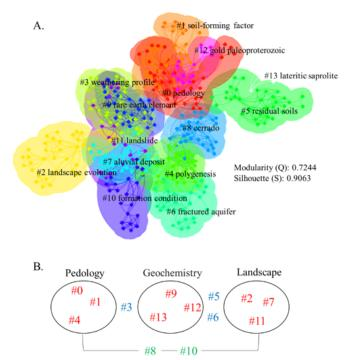
Figure 11. Keywords most commonly used in publications related to studying saprolite

most important and central information in the literature and are crucial to understanding the development trends of a given research field (Ma et al., 2022). CiteSpace was used to analyze such keywords and to identify trends and perspectives of present and future research (Chen, 2004). The size of the octahedron is proportional to the number of occurrences, and the connection between the octahedrons reflects the cooccurrence force between the keywords.

The 20 keywords used in this study are highlighted. The word 'Brazil', which symbolizes the advancement of saprolite studies in the Brazilian territory, appears in the center of the figure. A comparison of the words "Soil and Saprolite" revealed a greater occurrence of the first term and a lower occurrence of the second term. This same survey was carried out by Silva et al. (2022) on a global scale, where the same terminologies appeared with the same frequency number. The higher frequency of the word "soil" can be associated with the authors' concept of whether saprolite is part of the soil. In Brazil, several researchers prefer to use the term "soil", which encompasses the saprolite zone. Although the definition of saprolite is fairly narrow (rock altered in situ with little or no volume variation), its pedological nature depends on the soil definition adopted.

Another word that comes up frequently is "Classification." In Brazil, there is still no specific classification system for saprolite (Santos et al., 2018). This highlights the growing interest of Brazilian researchers in the development of a system for classifying the saprolite zone. The word "Rock" also appears in the list of words most frequently cited. This term is linked to the study of the source material, as shown in Figure 8, and may indicate the significant participation of geologists in studies involving saprolite. "Geochemistry", "Evolution", "Hematite", "Goethite", "Genesis" and "Profile" also appear more frequently, suggesting that the relationships between the sections at different depths in the regolith are of great interest to Brazilian researchers, especially in terms of their mineralogical aspects. This may suggest that publications on saprolite are more related to geological issues and weathering/pedogenic evolution of the regolith and less related to its geotechnical properties, for example.

To better understand saprolite studies, we combined keyword analysis with clustering (Figure 12A). A silhouette of S = 0.9063 was obtained, indicating that it is highly homogeneous since the closer to one the association of the keywords of each cluster is, the stronger the association. The modularity (Q = 0.7244) indicates good clustering quality throughout the network. The term "weathering profile" also appears in the cluster analysis and can be associated with studies on "lateriticsaprolite" (Negrão & Costa, 2021), which in turn is associated with "rare earth element" that are used as indicators of weathering processes (Faria Júnior et al., 2018; Ferreira et al., 2021), in addition to contributing to the search for the economically important minerals "gold-paleoproterozoic" (Varajão et al., 2020). The following terms were also found: "fractured aquifer", which is linked to the boundary of the saprolitic zone (NRC, 2001), and "cerrado", which is the biome with the largest number of studies on saprolite, based on the mapping performed by the state (Figure 3).



Research groups according to the authors. (Color figure online). Source: CiteSpace - Own elaboration

**Figure 12.** (A) Grouping of keywords for saprolite studies (differentiated by color) provided by CiteSpace. (B) Interpretation by the authors of the research groups

Other terms that appeared were "alluvial deposit" and "landscape", which are related to the transport of "allochthonous" material, which may imply the configuration of "landscape evolution". The term "residual soil", on the other hand, is associated with the material that remained in the place of origin. "Formation condition", "soil-forming factor", "polygenesis" and "pedology" are also subjects associated with studies on saprolithology (Santos et al., 2022a).

Based on the terms that were presented in the cluster analysis, the main saprolite research was centered on three groups "Pedology", "Geochemistry" and "Landscape" (Figure 12B). The symbols highlighted in red are topics related to the group. The topics in blue are closely linked between groups, and the topics in green present an intricate link between "Pedology and Landscape". Through this analysis, it was possible to visualize the main topics studied in the context of saprolithology and which topics have not yet been addressed.

Therefore, keywords involving the physical parameters of soil, microbiological and climate change did not appear to be the most cited. This may be due to the absence of well-established methods, the difficulty of accessing these materials or the time window considered for this paper since older studies generally focused on the geochemical and mineralogical aspects of saprolite. As a result, studies involving these subjects continue to merit consideration, as this approach is currently underutilized.

#### **CONCLUSIONS**

1. The number of articles published on saprolit\*/isalterit\*/ isoalterit\* shows an increasing trend during the period of 1992-2022. 2. Brazil has the largest silicate carbon sink (SCS) area in the world. In particular, the Amazon River and Paraná River Basins (24.41% of the global silicate carbon sink) have received little attention in saprolite research, especially the Amazon River Basin.

3. Most studies on saprolite have been developed by researchers from federal and state institutes. These researchers play an important role in networking with foreign researchers.

4. Research on saprolite has interdisciplinary characteristics, covering areas such as pedology, geology and geography.

5. Considering the number of articles published by study location, more articles were published on saprolite in the southeastern region than in the other regions of Brazil (98 of 193 locations; 50.77%). The ratio of articles-research-state to articles-author-state confirms the strong partnership that exists between researchers from several institutions in Brazil.

6. Brazilian saprolite papers were published mainly in the "Ecology, Earth, Marine" area and were cited by various other knowledge areas.

7. Keyword co-occurrence, cluster analysis, and group analysis indicated that the search hot key words in this field are "Soil," "Classification," "Profile," "Geochemistry," and "Goethite" and "Hematite". There is a lack of studies involving issues related to water dynamics, carbon dynamics, and microbial life in regolith/saprolite.

8. The saprolite geographical research frontier is the Amazon River Basin, and the methodological frontier is the study of water, carbon and microbial life.

**Contribution of authors:** L. F. Vieira da Silva worked conceptualization, data curation, methodology, writing - original draft, writing - review & editing, software, visualization. F. A. Pedron worked conceptualization, methodology, validation, writing - review & editing. J. C. Barros dos Santos worked conceptualization, formal analysis, methodology, writing - review & editing. A. A. Pinto worked conceptualization, formal analysis, methodology, writing - review & editing. A. C. Azevedo worked conceptualization, supervision, writing - original draft, writing - review & editing, methodology, data curation.

**Supplementary documents:** There are no supplementary sources.

**Conflict of interest:** The authors declare no conflict of interest.

**Financing statement:** There was no funding for this research.

Acknowledgments: LFVS to Coordenação de Aperfeiçoamento de Pessoal de Nível Superior (CAPES), Brazil, Grant code 001), ACA to Conselho Nacional de Desenvolvimento Científico e Tecnológico (CNPq), Research Grant (306636/2019/0).

## LITERATURE CITED

Agnoletto, E.; Leite, E. P. Identification of exploration gold targets in the Alta Floresta gold Province, Mato Grosso State, Brazil, based on an integrated interpretation of magnetic and geoelectrical data. Revista Brasileira de Geofísica, v.33, p.305-318, 2015.

- Ahmad, S.; Rehman, S. U.; Iqbal, A.; Farooq, R. K.; Shahid, A.; Ullah, M. I. Breast cancer research in Pakistan: A bibliometric Analysis. SAGE Open, v.1, p.1-17, 2021. https://doi. org/10.1177%2F21582440211046934
- Akbari, M.; Khodayar, M.; Khaleghi, A.; Danesh, M.; Padash, H. Technological innovation research in the last six decades: a bibliometric analysis. European Journal of Innovation Management, v.24, p.1806-1831, 2020. https://doi.org/10.1108/ EJIM-05-2020-0166
- Apoitia, L. F. M.; Rosa Filho, E. F.; Bitttencourt, A. V. L.; Hindy, E. Preliminary groundwater quality characterization in the municipality of Cuiabá, Mato Grosso State. Boletim Paranaense de Geociências, v.1, p.7-17, 2004.
- Aryadoust, V.; Tan, H. A. H.; Ng, L. Y. A scientometric review of rasch measurement: The rise and progress of a specialty. Frontiers in Psychology, v.10, p.1-16, 2019. https://doi.org/10.3389/ fpsyg.2019.02197
- Avelar, A. S.; Coelho Neto, A. L.; Lacerda, W. A.; Becker, L. B.; Mendonça, M. B. Mechanisms of the recent catastrophic landslides in the mountainous range of Rio de Janeiro, Brazil. Proceedings of the Second World Landslide Forum, v.1, p.1-5, 2013. http:// dx.doi.org/10.1007/978-3-642-31337-0-34
- Azzone, R. G.; Ruberti, E. The compositional evolution of the phylosillicates in the lateritic profile of the Catalão I: Ultramafic alkaline-carbonatitic complex (GO). Geologia USP - Série Científica, v.10, p.23-43, 2010. https://doi.org/10.5327/Z1519-874X2010000200003
- Bacellar, L. A. P.; Coelho Neto, A. L.; Lacerda, W. A. Controlling factors of gullying in the maracuja catchment, southeastern Brazil. Earth Surface Processes and Landforms, v.30, p.1369-1385, 2005. https:// doi.org/10.1002/esp.1193
- Bonini, C. D. S. B.; Dias, R. D. S.; Alves, M. C.; Abreu, C. A.; Vazques, E. V.; Paz-González, A. Micronutrient content of a revegetated Saprolite exposed by excavation of an oxisol. Communications in Soil Science and Plant Analysis, v.46, p.283-295, 2015. https:// doi.org/10.1080/00103624.2014.989045
- Brevik, E. C.; Miller, B. A. The use of soil surveys to aid in geologic mapping with an emphasis on the Eastern and Midwestern United States. Soil Horizons, v.56, p.1-9, 2015. https://doi.org/10.2136/ sh15-01-0001
- Carmo, I. O.; Vasconcelos, P. M. 40Ar/39Ar geochronology constraints on late Miocene weathering rates in Minas Gerais, Brazil. Earth and Planetary Science Letters, v.241, p.80-94, 2006. https://doi. org/10.1016/j.epsl.2005.09.056
- Cerri, R. I.; Rosolen, V.; Reis, F. A. G. V.; Pereira Filho, A. J.; Vemado, F.; Giordano, L. C.; Gabelini, B. M. The assessment of soil Chemical, physical, and structural properties as landslide predisposing factors in the Serra do Mar Mountain range (Caraguatatuba, Brazil). Bulletin of Engineering Geology and the Environment, v.79, p.3307-3320, 2020. https://doi.org/10.1007/s10064-020-01791-1
- Chen, C. A glimpse of the first eight months of the COVID-19 literature on Microsoft Academic Graph: themes, citation contexts, and uncertainties. Frontiers in Research Metrics and Analytics, v.5, p.1-15, 2020. https://doi.org/10.3389/frma.2020.607286
- Chen, C. CiteSpace II: Detecting and visualizing emerging trends and transient patterns in scientific literature. Journal of the American Society for Information Science and Technology, v.57, p.359-377, 2006. https://doi.org/10.1002/asi.20317

- Chen, C. Searching for intellectual turning points: Progressive knowledge domain visualization. Proceedings of the National Academy of Science, v.101, p.5303-5310, 2004. https://doi. org/10.1073/pnas.0307513100
- Chen, C. The CiteSpace Manual, college of computing and informatics. Drexel University, Philadelphia, PA, USA, 2014. Available on: <<u>http://cluster.isochool.drexel.edu/~cchen/citespace/</u> download/>. Accessed on: Jun. 2022.
- Chen, C.; Leydesdorff, L. Patterns of connections and movements in dual-map overlays: A new method of publication portfolio analysis. Journal of the Association for Information Science and Technology, v.65, p.334-351, 2014. https://doi.org/10.1002/ asi.22968
- Chen, C.; Song, M. Visualizing a field of research: A methodology of systematic scientometric reviews. Plos One, v.10, p.1-25, 2019. https://doi.org/10.1371/journal.pone.0223994
- Clemente, C. A.; Azevedo, A. C. Mineral Weathering in acid saprolites from subtropical, southern Brazil. Scientia Agrícola, v.64, p.601-607, 2007. https://doi.org/10.1590/S0103-90162007000600007
- Clemente, C. A.; Demattê, J. A. M.; Mafra, A. L.; Bentivenha, S. R. P. Spectral reflectance and Mineralogy of soil materials developed from diabase. Scientia Agrícola, v.57, p.1-10, 2000. https://doi. org/10.1590/S0103-90162000000100026
- CNRH Conselho Nacional de Recursos Hídricos. Brasília: Ministério do Meio Ambiente, 2003. Available on: <a href="https://www.gov.br/mma/pt-br/composicao/orgaos-colegiados/conselho-nacional-de-recursos-hidricos">https://www.gov.br/mma/pt-br/composicao/orgaos-colegiados/conselho-nacional-de-recursos-hidricos</a>. Accessed on: Mar. 2022.
- Coelho, C. V. S.; Rosolen, V. Morphological, mineralogical and chemical characterization of the alteration levels of Marília formation (Serra da galga member) from the Neo Cretaceous of Bauru basin, in the Triângulo Mineiro (MG). Pesquisas em Geociências, v.43, p.139-151, 2016.
- Coelho, M. R.; Vidal-Torrado, P. Characterization and genesis of plinthic profiles developed on sandstone (Bauru Group).
  I - Chemical properties. Revista Brasileira de Ciência do Solo, v.27, p.483-494, 2003. https://doi.org/10.1590/S0100-06832003000300010
- Coelho, M. R.; Vidal-Torrado, P. Characterization and genesis of plinthic profiles developed on sandstone (Bauru Group). II -Mineralogical Properties, v.27, p.495-507, 2003. https://doi. org/10.1590/S0100-06832003000300011
- Conceição, F. T.; Vasconcelos, P. M.; Godoy, L. H.; Navarro, G. R. B.; Montibeller, C. C.; Sardinha, D. S. Water/rock interactions, Chemical Weathering and erosion, and supergene enrichment in the Tapira and Catalão I alkaline-carbonatite complexes, Brazil. Journal of Geochemical Exploration, v.237, e106999, 2022. https://doi.org/10.1016/j.gexplo.2022.106999
- Cooper, M.; Vidal-Torrado, P. Ferriargillan genesis in argillic B horizons of a soil sequence over diabase in Piracicaba. Scientia Agrícola, v.57, p.745-750, 2000. https://doi.org/10.1590/S0103-90162000000400024
- Cornelius, M.; Porto, C. G.; Dunn, C. E.; Butt, C. R. M.; Oates, C.; Coelho, R. Soil and biogeochemical signatures of the Aripuanã base metal deposit, Mato Grosso, Brazil. Geochemistry: Exploration, Environment, Analysis, v.7, p.179-192, 2007. https:// doi.org/10.1144/1467-7873/07-130

- Costa, E. U. C.; Santos, J. C. B.; Azevedo, A. C.; Araújo Filho, J. C.; Neves, L. V. M. W.; Vidal-Torrado, P.; Souza Júnior, V. S. Mineral alteration and genesis of Al-rich soils derived from conglomerate deposits in Cabo Basin, NE Brazil. Catena, v.16, p.198-211, 2018. https://doi.org/10.1016/j.catena.2018.04.039
- Costa, J. R.; Pedron, F. A.; Dalmolin, R. S. D.; Schenato, R. B. Field description and identification of diagnostic qualifiers for urban soils in Brazil. Revista Brasileira de Ciência do Solo, v.43, p.0180121, 2019. https://doi.org/10.1590/18069657rbcs20180121
- Costa, M. L.; Kern, D. C.; Pinto, A. H. E.; Souza, J. R. T. The ceramic artifacts in archaeological black earth (terra preta) from lower Amazon region, Brazil: Mineralogy. Acta Amazonica, v.34, p.165-178, 2004.
- Costa, M.L.; Moraes, E.L. Mineralogy, Geochemistry and genesis of kaolins from the Amazon region. Mineralium Deposita, v.33, p.283-297, 1998.
- Costa, N. O.; Botelho, N. F.; Garnier, J. Concentration of rare earth elements in the faixa placha tin deposit, Pedra Branca A-Type granitic Massif, central Brazil, and its potential for ion-adsorptiontype REE-Y mineralization. Ore Geology Reviews, v.123, p.103606, 2020. https://doi.org/10.1016/j.oregeorev.2020.103606
- De Assis, I. R.; Dias, L. E.; Abrahão, W. A. P.; Ribeiro Júnior, E. S.; Mello, J. W. V. Cover layers to the growth of trees and shrobs over a sulfide spoil from gold mining. Revista Árvore, v.35, p.941-947, 2011. https://doi.org/10.1590/S0100-67622011000500019
- Drahota, P.; Kulakowski, O.; Culka, A.; Knappová, M.; Rohovec, J.; Veselovský, F.; Racek, M. Arsenic Mineralogy of near-neutral soils and mining waste at the Smolotely-Lísnice historical gold district, Czech Republic. Applied Geochemistry, v.89, p.243-254, 2018. https://doi.org/10.1016/j.apgeochem.2017.12.018
- Ehlen, J. Above the weathering front: contrasting approaches to the study and classification of weathered mantle. Geomorphology, v.67, p.7-21, 2005. https://doi.org/10.1016/j.geomorph.2004.09.026
- Einloft, R.; Ruiz, H. A.; Costa, L. M.; Schaefer, C. E. G. R.; Griffith, J. J.; Silva Júnior, W. M.; Passos, R. R. Long-term monitoring of vegetative stabilization of a road slope of gnaisse saprolite in Minas Gerais. Revista Brasileira de Ciência do Solo, v.37, p.260-270, 2013. https://doi.org/10.1590/S0100-06832013000100027
- Faria Júnior, I. R.; Luvizotto, G. L.; Rosolen, V. S. Trace elements, rare Earth elements and scandium concentration in a weathering profile of metaultramafic rock (Bom Jesus da Penha, Minas Gerais, Brazil). Revista do Instituto de Geociências - USP, v.18, p.3-17, 2018. https://doi.org/10.11606/issn.2316-9095.v18-136845
- Ferreira, E. P.; Guerra, A. R.; Azevedo, A. C. Rare Earth elements in gneiss regoliths in southern Minas Gerais, Brazil. Scientia Agrícola, v.78, e20190190, 2021. https://doi.org/10.1590/1678-992X-2019-0190
- Ferreira, Q. C. G.; Bacellar, L. A. P. Analysis of chemical mobility of leachate contaminants in gneiss saprolite of Belo Horizonte solid waste landfill (CTRS BR040), South-Eastern Brazil. Soils and Rocks, v.37, p.50-59, 2014. https://doi.org/10.28927/SR.371051
- Figueiredo, M. A.; Varajão, A. F. D. C.; Fabris, J. D.; Loutfi, I. S.; Carvalho, A. P. Superficial alteration and pedogeomorphology in the south of the Bacao Complex - Quadrilátero Ferrífero - MG, Brazil. Revista Brasileira de Ciência do Solo, v.28, p.713-729, 2004. https://doi.org/10.1590/S0100-06832004000400012

- Flamínio Filho, L. C. E.; Hartwig, M. E.; Moreira, C. A. EPB excavation in transitional mixed face: Line 5 - Lilac (São Paulo Metro, Brazil).
  Bulletin of Engineering Geology and the Environment, v.81, p. 1-11, 2022. https://doi.org/10.1007/s10064-022-02694-z
- Furian, S.; Barbiéro, L.; Boulet, R.; Curmi, P.; Grimaldi, M.; Grimaldi, C. Distribution and dynamics of gibbsite and kaolinite in an oxisol of Serra do Mar, southeastern Brazil. Geoderma, v.106, p.83-100, 2002. https://doi.org/10.1016/S0016-7061(01)00117-3
- Furquim, S. A. C.; Almeida, I. S. Urban soils in Brazil: A review. Revista Brasileira de Ciência do Solo, v.46, p.0210124, 2022. https://doi. org/10.36783/18069657rbcs20210124
- Futai, M. M.; Almeida, M. S. S. An experimental investigation of the mechanical behaviour of an unsaturated gneiss residual soil. Géotechnique, v.55, p.201-2013, 2005. https://doi.org/10.1680/ geot.2005.55.3.201
- Futai, M. M.; Almeida, M.; Lacerda, W. A. Yield, strength, and critical State behavior of a tropical saturated soil. Journal of Geotechnical and Geoenvironmental Engineering, v.130, p.1169-1179, 2004. https://doi.org/10.1061/(ASCE)1090-0241(2004)130:11(1169)
- Futai, M. M.; Lacerda, W. A.; Martins, A. P. S. Influence of physicochemical interactions on the mechanical behavior of tropical residual gneiss soils. Soils and Rocks, v.38, p.9-25, 2015. https://doi.org/10.28927/SR.381009
- Galarza, M.A.; Macambira, M.J.B. Geocronologia e evolução crustal da área do depósito de Cu-Au Gameleira, Província Mineral de Carajás (Pará), Brasil. Geologia USP, v.2, p.1-12, 2002. https://doi. org/10.5327/S1519-874X2002000100012
- Galvão, C. B.; Elsharief, A.; Simões, G. F. Effects of lime on permeability and compressibility of two tropical residual soils. Journal of Environmental Engineering, v.130, p.1-9, 2004. https:// doi.org/10.1061/(ASCE)0733-9372(2004)130:8(881)
- Gerscovick, D. M. S.; Vargas, E. A.; Campos, T. M. P. On the evaluation of unsaturated flow in a natural slope in Rio de Janeiro, Brazil. Engineering Geology, v.88, p.23-40, 2006. https://doi. org/10.1016/j.enggeo.2006.07.008
- Guimarães, C. C. B.; Demattê, J. A. M.; Azevedo, A. C.; Silva, R. C. Interpreting Regolith data to infer groundwater potential contamination in Piracicaba, Brazil. Journal of South American Earth Sciences, v.109, p.103298, 2021. https://doi.org/10.1016/j. jsames.2021.103298
- Han, Q.; Li, Z.; Fu, Y.; Liu, H.; Guo, H.; Guan, X.; Niu, M.; Zhang, C. Analyzing the research landscape: Mapping frontiers and hot spots in anticancer research using bibliometric analysis and research network pharmacology. Frontiers in Pharmacology, v.14, p.1-17, 2023. https://doi.org/10.3389/fphar.2023.1256188
- He, K.; Zhang, J.; Zeng, Y. Knowledge domain and emerging trends of agricultural waste management in the field of social science: A scientometric review. Science of the total environment, v.670, p.236-244, 2019. https://doi.org/10.1016/j.scitotenv.2019.03.184
- Horbe, A. M. C.; Anand, R. R. Bauxite on igneous rocks from Amazonia and Southwestern of Australia: Implication for weathering process. Journal of Geochemical Exploration, v.111, p.1-12, 2011. https://doi.org/10.1016/j.gexplo.2011.06.003
- Horbe, A. M. C.; Costa, M. L. Geochemical evolution of a lateritic Sn-Zr-Th-Nb-Y-REE-bearing ore body derived from apogranite: the case of Pitinga, Amazonas - Brazil. Journal of Geochemical Exploration, v.66, p.339-351, 1999. https://doi.org/10.1016/S0375-6742(99)00002-3

- Horbe, A. M. C.; Costa, M. L. Perfil laterítico mineralizado a Sn, Zr, Th, Nb, Y e ERT (Serra do Madeira - Pitinga - AM): Evolução mineralógica e geoquímica. Anais da Academia Brasileira de Ciências, v.68, p.193-210, 1997.
- Horbe, A. M. C.; Horbe, M. A.; Suguio, K. Tropical spodosols in northeastern Amazonas State, Brazil. Geoderma, v.119, p.55-68, 2004. https://doi.org/10.1016/S0016-7061(03)00233-7
- Horbe, A.M.C.; Paiva, M.R.P.; Motta, M.B.; Horbe, M.A. Mineralogy and geochemistry of Neogene and Quaternary sediment profiles from the Solimões Basin in the region of Coari, Amazonas. Acta Amazonica, v.37, p.81-90, 2007.
- Hu, S.; Zhou, W.; Wang, S.; Xiao, Z.; Li, Q.; Zhou, H.; Liu, M.; Deng, H.; Wei, J.; Zhu, W.; Yang, H.; Lv, X. Global Research trends and hotspots on mitochondria in acute lung injury from 2012-2021: A bibliometric analysis. International Journal of Environmental Research and Public Health, v.20, e585, 2022. https://doi.org/10.3390/ijerph20010585
- IBGE Instituto Brasileiro de Geografia e Estatística. Área Territorial. Available on: <a href="https://www.ibge.gov.br/geociencias/organizacao-do-territorio/">https://www.ibge.gov.br/geociencias/organizacaodo-territorio/</a>. Accessed on: Out. 2022.
- Lacerda, W. A. Landslide initiation in saprolite and colluvium in southern Brazil: Field and laboratory observations. Geomorphology, v.87, p.104-119, 2007. https://doi.org/10.1016/j.geomorph.2006.03.037
- Larizzatti, J.H.; Oliveira, S.M.B.; Butt, C.R.M. Morphology and composition of gold in a lateritic profile, fazenda Pison "Garimpo", Amazon, Brazil. Journal of South American Earth Sciences, v.25, p.359-376, 2008. https://doi.org/10.1016/j.jsames.2007.06.002
- Lee, Y. C.; Chen, C.; Tsai, X. T. Visualizing the knowledge domain of nanoparticle drug delivery technologies: A scientometric review. Applied Sciences, v.6, p.1-14, 2016. https://doi.org/10.3390/ app6010011
- Liu, Y.; Wu, K.; Zhao, R. Bibliometric analysis of research on soil health from 1999 to 2018. Journal of Soils and Sediments, v.20, p.1513-1525, 2020. https://doi.org/10.1007/s11368-019-02519-9
- Ma, X.; Luo, H.; Liao, J.; Zhao, J. The knowledge domain and emerging trends in apple detection based on NIRS: A scientometric analysis with CiteSpace (1989-2021). Food Science & Nutrition, v.10, p.1-12, 2022. https://doi.org/10.1002/fsn3.3010
- Machado, H. A.; Oliveira, F. S.; Oliveira, C. V. Genesis and landscape insertion of the ferruginous duricrust (Canga) at Pedra Rachada Massif Quadrilátero Ferrífero, MG. Revista Brasileira de Geomorfologia, v.22, p.1-24, 2021. http://dx.doi.org/10.20502/ rbg.v22i1.1933
- Machado, M. L.; Porto, C. G.; Santoro, L.; Putzolu, F.; Neumann, R.; Bastos Neto, A.; Polivanov, H.; Herrington, R. The origin of supergene nickeliferous chlorite in the Santa Fé Ni-laterite deposit, GO, Brazil. Brazilian Journal of Geology, v.51, e20200119, 2021. https://doi.org/10.1590/2317-4889202120200119
- Manning, D. A. C.; Renforth, P.; Lopez-Capel, E.; Robertson, S.; Ghazireh, N. Carbonate precipitation in artificial soils produced from basaltic quarry fines and composts: An opportunity for passive carbon sequestration. International Journal of Greenhouse Gas Control, v.17, p.309-317, 2013. https://doi.org/10.1016/j. ijggc.2013.05.012
- Marques, F. A.; Ribeiro, M. R.; Bittar, S. M. B.; Tavares Filho, N. A.; Lima, J. F. W. F. Characterization and classification of neosols on the Fernando de Noronha Island, Pernambuco, Brazil. Revista Brasileira de Ciência do Solo, v.31, p.1553-1562, 2007. https://doi. org/10.1590/S0100-06832007000600032

- Martini, A. F.; Valani, G. P.; Boschi, R. S.; Bovi, R. C.; Da Silva, L. F. S.; Cooper, M. Is soil quality a concern in sugarcane cultivation?
  A bibliometric review. Soil and Tillage Research, v.204, e104751, 2020. https://doi.org/10.1016/j.still.2020.104751
- Mathian, M.; Bueno, G. T.; Balan, E.; Fritsch, E.; Nascimento, N. R.; Selo, M.; Allard, T. Kaolinite dating from Acrisol and Ferralsol: A new key to underastanding the landscape evolution in NW Amazonia (Brazil). Geoderma, v.370, e114354, 2020. https://doi. org/101016/j.geoderma.2020.114354
- Melo, L. G. F. S. Some case histories with lessons to learn in dam engineering. Soils and Rocks, v.41, p.267-307, 2018. https://doi.org/10.28927/SR.413267
- Melo, V. F.; Schaefer, C. E. G. R.; Novais, R. F.; Fontes, M. P. F. Chemical and mineralogical properties of kaolinite-rich Brazilian soils. Soil Science Society of America Journal, v.65, p.1324-1333, 2001. https://doi.org/10.2136/sssaj2001.6541324x
- Melo, V. F.; Schaefer, C. E. G. R.; Novais, R. F.; Singh, B.; Fontes, M. P. F. Potassium and magnesium in clay minerals of some Brazilian soils as indicated by A sequential extraction procedure. Communications in soil science and plant analysis, v.33, p.2203-2225, 2002. https://doi.org/10.1081/CSS-120005757
- Merdy, P.; Lucas, Y.; Coulomb, B.; Melfi, A. J.; Montes, C. R. Soil organic carbon mobility in equatorial podzols: soil column experiments. Article, v.7, p.585-594, 2021. https://doi.org/10.5194/soil-7-585-2021
- Milagres, A. R.; Oliveira, F. S.; Varajão, A. F. D. C.; Varajão, C. A. C. Ferruginous duricrusts associated with Diamond occurrences in the Diamantina Plateau, south Espinhaço Range, Brazil. Journal of South American Earth Sciences, v.111, e103503, 2021. https:// doi.org/10.1016/j.jsames.2021.103503
- Mokhnacheva, Y. V.; Tsvetkova, V. A. Bibliometric analysis of soil Science as a scientific area. Eurasian Soil Science, v.53, p.838-844, 2020. https://doi.org/10.1134/S1064229320060095
- Monteiro, H. S.; Vasconcelos, P. M.; Farley, K. A.; Spier, C. A.; Mello, C. L. (U-Th)/He geochronology of goethite and the origin and evolution of cangas. Geochimica et Cosmochimica Acta, v.131, p.267-289, 2014. https://doi.org/10.1016/j.gca.2014.01.036
- Montes, C. R.; Melfi, A. J.; Carvalho, A.; Coelho, A. C. V. Polygenetic processes in the genesis of clay deposits of Poços de Caldas alkaline massif in southeastern Brazil. Applied Clay Science, v.119, p.424-430, 2016. https://doi.org/10.1016/j.clay.2015.04.026
- Montiel, D. C. G.; Coe, M. T.; Cruz, M. P.; Ferreira, J. N.; Da Silva, E. M.; Davidson, E. A. Estimating seasonal changes in volumetric soil water content at landscape scales in a savanna ecosystem using two-dimensional resistivity profiling. Earth Interactions, v.12, p.1-25, 2008. https://doi.org/10.1175/2007EI238.1
- Morais, F.; Bacellar, L. A. P.; Sobreira, F. G. Erodibility analysis of gneiss saprolite. Revista Brasileira de Ciência do Solo, v.28, p.1055-1062, 2004. https://doi.org/10.1590/S0100-06832004000600014
- Moreira, C. A.; Leandro, C.; Lopes, C. T.; Ilha, L. M. Dc resistivity investigation in a fractured aquifer system contaminated by leachate from an old dump. Geofísica Internacional, v.56, p.345-358, 2017. https://doi.org/10.22201/igeof.00167169p.2017.56.4.1827
- Moreira, R. F.; Polivanov, H. Determination of the erodibility parameters of a cutting slope in Sana River sub-basin (Macaé, RJ, Brazil). Anuário do Instituto de Geociências, v.42, p.682-694, 2019. https://doi.org/10.11137/2019\_1\_682\_694

- Moreira, R. F.; Polivanov, H. Erosive potential of a cut slope soil profile through inderbitzen tests. Geo UERJ, v.32, p.32158, 2018. http:// dx.doi.org/10.12957/geouerj.2018.32158
- Muggler, C. C.; Buurman, P.; Van Doesburg, J. D. J. Weathering trends and parent material characteristics of polygenetic oxisols from Minas Gerais, Brazil: I. Mineralogy. Geoderma, v.138, p.39-48, 2007. https://doi.org/10.1016/j.geoderma.2006.10.008
- Muggler, C. C.; Van Griethuysen, C.; Buurman, P.; Pape, T. Aggregation, organic matter, and iron oxide morphology in oxisols from Minas Gerais, Brazil. Soil Science, v.164, p.759-770, 1999. https://doi.org/10.1097/00010694-199910000-00007
- Nan, W.; Li, S.; Dong, Z.; Yao, P. CH<sub>4</sub> fluxes and diffusion within soil profiles subjected to different fertilizer regimes on China's Loess Plateau. Agriculture, Ecosystems & Environment, v.287, p.1-14, 2020. https://doi.org/10.1016/j.agee.2019.106679
- Nascimento, N. R.; Bueno, G. T.; Fritsch, E.; Herbillon, A. J.; Allard, T.; Melfi, A. J.; Astolfo, R.; Boucher, H.; Li, Y. Podzolization as a deferralitization process: a study of an acrisol-podzol sequence derived from palaeozoic sandstones in the northern upper Amazon Basin. European Journal of Soil Science, v.55, p.523-538, 2004. https://doi.org/10.1111/j.1365-2389.2004.00616.x
- Negrão, L. B. A.; Costa, M. L. Mineralogy and Geochemistry of a bauxite-bearing lateritic profile supporting the identification of its parent rocks in the domain of the huge Carajás iron deposits, Brazil. Journal of South American Earth Sciences, v.108, e103164, 2021. https://doi.org/10.1016/j.jsames.2021.103164
- Novaes Filho, J. P.; Couto, E. G.; Rodrigues, L. C. M.; Chig, L. A.; Johnson, M. S. Indicativos de descontinuidade litológica de regolitos derivados de granitos em uma microbacia sob floresta Amazônica, em Juruena - MT. Revista Brasileira de Ciências do Solo, v.36, p.317-324, 2012.
- NRC National Research Council of the National Academies: Basic Research Opportunities in Earth Science. Available on: <a href="https://tethys.pnnl.gov/organization/national-research-council-national-academies-nrc">https://tethys.pnnl.gov/organization/national-research-council-national-academies-nrc</a>-. Accessed on: Jun. 2001.
- Oliveira, F. S.; Varajão, A. F. D. C.; Varajão, C. A. C.; Boulangé, B.; Costa, J. L. G.; Vessani, L. A. Supergenic alteration and tropical morphogenesis in the Barro Alto stratiform mafic-ultramafic complex, GO. Geociências, v.28, p.255-272, 2009.
- Oliveira, F. S.; Varajão, A. F. D. C.; Varajão, C. A. C.; Boulangé, B. A comparison of properties of clay minerals in isalteritic and in degraded facies. Clay Minerals, v.48, p.697-711, 2013. https://doi.org/10.1180/claymin.2013.048.5.03
- Oliveira, F. S.; Varajão, A. F. D. C.; Varajão, C. A. C.; Gomes, N. S. Bauxitisation of anorthosites from central Brazil. Geoderma, v.167-168, p.319-327, 2011. https://doi.org/10.1016/j. geoderma.2011.09.006
- Oliveira, F. S.; Varajão, A. F. D. C.; Varajão, C. A. C.; Soares, C. C. V. Mineralogical, micromorphological and geochemical evolution of the facies from the bauxite deposit of Barro alto, central Brazil. Catena, v.105, p.29-39, 2013. https://doi.org/10.1016/j. catena.2013.01.004
- Oliveira, G. N. R.; Campos, J. E. G.; Gomes, A. W.; Moura, F. G. Hydrodynamic characterization of the Batalha aquifer in the northwest region of Minas Gerais, State, Brazil. Anuário do Instituto de Geociências, v.44, p.1-11, 2021. https://doi. org/10.11137/1982-3908\_2021\_44\_36700

- Oliveira, S. M. B.; Campos, E. G. Gold-bearing iron duricrust in Central Brazil. Journal of Geochemical Exploration, v.41, p.309-323, 1991. https://doi.org/10.1016/0375-6742(91)90005-F
- Oliveira, S. M. B.; Imbernon, R. A. L. Weathering alteration and related REE concentration in the Catalão I carbonatite complex, centra Brazil. Journal of South American Earth Sciences, v.11, p.379-388, 1998. https://doi.org/10.1016/S0895-9811(98)00024-8
- Oliveira, S. M. B.; Larizzatti, J. H. Some observations on gold in the weathering profile at Garimpo Porquinho, an artisanal mine in the Tapajós region, Brazilian Amazon. Geologia - USP série científica, v.5, p.1-11, 2005. https://doi.org/10.5327/S1519-874X2006000100001
- Oliveira, S. M. B.; Trescases, J. J.; Melfi, A. J. Lateritic nickel deposits of Brazil. Mineralium Deposita, v.27, p.137-146, 1992.
- Ouyang, W.; Wang, Y.; Lin, C.; He, Mengchang.; Hao, F.; Liu, H.; Zhu, W. Heavy metal loss from agricultural watershed to aquatic system: A scientometrics review. Science of the Total Environment, v.637-638, p.208-2020, 2018. https://doi. org/10.1016/j.scitotenv.2018.04.434
- Peixoto, S. F.; Horbe, A. M. C.; Soares, T. M.; Freitas, C. A.; Sousa, E. M. D.; Iza, E. R. H. F. Boolean and fuzzy logic operators and multivariate linear regression applied to airborne gamma-ray spectrometry data for regolith mapping in granite-greenstone terrain in Midwest Brazil. Journal of South American Earth Sciences, v.112, e103562, 2021. https://doi.org/10.1016/j. jsames.2021.103562
- Phillips, J. D.; Pawlik, L.; Samonil, P. Weathering fronts. Earth-Science Reviews, v.198, e102925, 2019. https://doi.org/10.1016/j. earscirev.2019.102925
- Porto, C. G. Geochemical exploration challenges in the regolith dominated Igarapé Bahia gold deposit, Carajás, Brazil. Ore Geology Reviews, v.73, p.432-450, 2016. https://doi.org/10.1016/j. oregeorev.2015.10.027
- Porto, C. G.; Hale, M. Gold redistribution in the stone line lateritic profile of the Posse deposit, central Brazil. Economic Geology, v.90, p.308-321, 1995. https://doi.org/10.2113/gsecongeo.90.2.308
- Porto, M. F. A.; Porto, R. L. L. Gestão de bacias hidrográficas. Estudos Avançados, v.63, p.43-60, 2008. https://doi.org/10.1590/S0103-40142008000200004
- Prosdocimi, G. A. S.; Braga, M. A. S.; Barbosa, M. R.; Brandi, I. V. Geoelectrical signatures and their relationships with the lateritic horizons: A case study of the N4EN Mine's iron cave, Carajás complex, Brazil. Brazilian Journal of Geophysics, v.37, p.343-356, 2019. https://doi.org/10.22564/rbgf.v37i4.2013
- R Core Team. R: A language and environment for statistical computing. Vienna: R Foundation for Statistical Computing, 2016. Available on: <a href="https://www.r-project.org/">https://www.r-project.org/</a>>. Accessed on: Feb. 2023.
- Ratié, G.; Jouvin, D.; Garnier, J.; Rouxel, O.; Miska, S.; Guimarães, E.;
  Vieira, L. C.; Sivry, Y.; Zelano, I.; Pelletier, E. M.; Thil, F.; Quantin,
  C. Nickel isotope fractionation during tropical weathering of ultramafic rocks. Chemical Geology, v.402, p.68-76, 2015. https://doi.org/10.1016/j.chemgeo.2015.02.039
- Renforth, P.; Leake, J. R.; Edmondson, J.; Manning, D. A. C.; Gaston, K. J. Designing a carbon capture function into urban soils. Urban Design and Planning, v.164, p.121-128, 2011. https://doi. org/10.1680/udap.2011.164.2.121

- Ribeiro, L. F. B.; Ribeiro, M. C. S. Palaeosurfaces mapping and associated supergene copper deposits identification as mineral exploration tool Itapeva and Ribeirão branco region - Ribeira Valley, State of São Paulo, Brazil. Geociências, v.29, p.519-526, 2010.
- Rocha, B. P.; Pedrini, R. A. A.; Giacheti, H. L. Go/N ratio in tropical soils from Brazil. Electronic Journal of Geotechnical Engineering, v.20, p.1915-1933, 2015.
- Rosolen, V.; Bueno, G. T.; Melfi, A. J.; Montes, C. R.; Coelho, C. V. S.; Ishida, D. A.; Govone, J. S. Evolution of iron crust and clayey ferralsol in deeply weathered sandstones of Marília formation (western Minas Gerais State, Brazil). Journal of South American Earth Sciences, v.79, p.421-430, 2017. https://doi.org/10.1016/j. jsames.2017.09.001
- Rosolen, V.; Bueno, G.; Bonotto, D. The application of U-isotopes to assess weathering in contrasted soil-water regime in Brazil. Applied Radiation and isotopes, v.132, p.157-163, 2018. https://doi.org/10.1016/j.apradiso.2017.11.034
- Rousseeuw, P. J. Silhouettes: A graphical aid to the interpretation and validation of cluster analysis. Journal of Computational and Applied Mathematics, v.20, p.53-65, 1987. https://doi. org/10.1016/0377-0427(87)90125-7
- Salgado-Campos, V. M. J.; Bertolino, L. C.; Silva, F. J.; Mendes, J. C. Mineralogical characterization of clay mineral assemblages from Rio de Janeiro pegmatites to identify kaolinite and/or halloysite deposits. Cerâmica, v.66, p.483-495, 2020. https://doi.org/10.1590/0366-69132020663802928
- Sampaio, L. F.; Oliveira, M. P. P.; Cassaro, R.; Rodrigues, V. G. S.; Pejon, O. J.; Sígolo, J. B.; Ferreira, V. M. Gully erosion, land uses, water and soil dynamics: A case study of Nazareno (Minas Gerais, Brazil). DYNA, v.83, p.198-206, 2016. http://dx.doi.org/10.15446/ dyna.v83n199.54843
- Santana, I. V.; Botelho, N. F. REE residence, behaviour and recovery from a weathering profile related to the Serra Dourada Granite, Goiás/Tocantins States, Brazil. Ore Geology Reviews, v.143, e104751, 2022. https://doi.org/10.1016/j.oregeorev.2022.104751
- Santos, H. G.; Jacomine, P. K. T.; Anjos, L. H. C.; Oliveira, V. A.; Lumbreras, J. F.; Coelho, M. R.; Almeida, J. A.; Araújo Filho, J. C.; Oliveira, J. B.; Cunha, T. J. F. Sistema Brasileiro de Classificação de Solos. 5.ed. Brasília: Embrapa Solos, 2018. 355p.
- Santos, J. C. B.; Le Pera, E.; Oliveira, C. S.; Souza Júnior, V. S.; Pedron, F. A.; Corrêa, M. M.; Azevedo, A. C. Impact of Weathering on REE distribution in soil-saprolite profiles developed on orthogneisses in Borborema Province, NE Brazil. Geoderma, v.347, p.103-117, 2019a. https://doi.org/10.1016/j.geoderma.2019.03.040
- Santos, J. C. B.; Le Pera, E.; Souza Júnior, V. S.; Corrêa, M. M.; Azevedo, A. C. Gneiss Saprolite Weathering and soil genesis along an eastwest regolith sequence (NE Brazil). Catena, v.150, p.279-290, 2017. https://doi.org/10.1016/j.catena.2016.11.031
- Santos, J. C. B.; Le Pera, E.; Souza Júnior, V. S.; Oliveira, C. S.; Corrêa, M. M.; Azevedo, A. C. Porosity and genesis of clay in gneiss saprolites: The relevance of saprolithology to whole regolith pedology. Geoderma, v.319, p.1-13, 2018. https://doi. org/10.1016/j.geoderma.2017.12.031
- Santos, J. C. B.; Oliveira, C. S.; Le Pera, E.; Sartor, L. R.; Corrêa, M. M.; Silva, A. H. N.; Santos, R. A.; Silva, L. F. V.; Müller, C. R.; Azevedo, A. C. Saprolithology Applied to Pedology: Mineral alteration in soil-saprolite profiles along a climate gradient in Triunfo Massif (NE Brazil). Catena, v.213, e106214, 2022a. https:// doi.org/10.1016/j.catena.2022.106214

- Santos, J. C. B.; Oliveira, C. S.; Le Pera, E.; Sartor, L. R.; Corrêa, M. M.; Silva, A. H. N.; Müller, C. R.; Santos, R. A.; Azevedo, A. C. Saprolithology applied to Pedology: Integrated study of soil and Saprolite derived from crystalline rocks to better understand properties of whole regoliths along a climate gradient (NE Brazil). Geoderma, v.409, e115602, 2022b. https:// doi.org/10.1016/j.geoderma.2021.115602
- Santos, M. C.; Varajão, A. F. D. C.; Yvon, J. Genesis of clayey bodies in Quadrilátero Ferrífero, Minas Gerais, Brazil. Catena, v.55, p.277-291, 2004. https://doi.org/10.1016/S0341-8162(03)00106-1
- Santos, R. A.; Sermarini, R. A.; Guerra, A. R.; Santos, J. C. B.; Azevedo, A. C. Field perception of the boundary between soil and saprolite by pedologists and its differentiation using mathematical models. Revista Brasileira de Ciência do Solo, v.43, e0180104, 2019b. https://doi.org/10.1590/18069657rbcs20180104
- Schaefer, C. E. R. Brazilian latosols and their B horizon microstructure as long-term biotic constructs. Australian Journal of Soil Research, v.39, p.909-926, 2001. https://doi. org/10.1071/SR00093
- Shi, S.; Yin, J. Global research on carbon footprint: A scientometric. Environmental Impact Assessment Review, v.89, e106571, 2021. https://doi.org/10.1016/j.eiar.2021.106571
- Silva, A. C.; Resende, I.; Costa, R. C.; Uagoda, R. E. S.; Avelar, A. S. Geophysical for granitic joint pattern and subsurface hydrology related to slope instability. Journal of Applied Geophysics, v.199, e104607, 2022. https://doi.org/10.1016/j.jappgeo.2022.104607
- Silva, A. C.; Vidal-Torrado, P. Genesis of humic oxisols and its relationships with the evolution of the landscape of a cratonic area in the South of Minas Gerais State, Brazil. Revista Brasileira de Ciência do Solo, v.23, p.329-341, 1999. https:// doi.org/10.1590/S0100-06831999000200017
- Silva, A.C.S.; Costa, M.L. Genesis of the "soft" iron ore at S11D deposit, in Carajás, Amazon Region, Brazil. Brazilian Journal of Geology, v.50, e20180128, 2020. https://doi.org/10.1590/2317-48892020180128
- Silva, J. P. S. Impactos ambientais causados por mineração. Revista Espaço da Sophia, v.8, p.1-10, 2007.
- Silva, L. F. V.; Santos, J. C. B.; Oliveira, C. S.; Azevedo, A. C. Saprolite: A bibliometric study from 1990 to 2020. Journal of South American Earth Sciences, v.115, p.1-10, 2020. https:// doi.org/10.1016/j.jsames.2022.103729
- Silva, T. O.; Carvalho, C. A. B.; Lima, D. C.; Calijuri, M. L.; Machado, C. C.; Oliveira, T. M. Low traffic secondary road subgrade evaluation by geotechnical tests. Revista Árvore, v.35, p.825-833, 2011. https://doi.org/10.1590/S0100-67622011000500008
- Silva, V. H. R. M.; Ávila, C. A.; Neumann, R.; Faulstich, F. R. L.; Alves, F. E. A.; Almeida, F. B.; Cidade, T. P.; Sousa, S. S. C. G. Oxycalciomicrolite, (Ca, Na)<sub>2</sub>(Ta, Nb, Ti)<sub>2</sub>O<sub>6</sub>(O, F), a new member of the microlite group (pyrochlore supergroup) from the paleoproterozoic São João del Rei pegmatite province, Minas Gerais State, Brazil. Mineralogical Magazine, v.84, p.854-858, 2020. https://doi.org/10.1180/mgm.2020.74
- Simas, F. N. B.; Schaefer, E. G. R.; Fernandes Filho, E. I.; Chagas, A. C.; Brandão, P. C. Chemistry, Mineralogy and micropedology of Highland soils on crystalline rocks of Serra da Mantiqueira, southeastern Brazil. Geoderma, v.125, p.187-201, 2005. https://doi.org/10.1016/j.geoderma.2004.07.013

- Sobieraj, J. A.; Elsenbeer, H.; Coelho, E. M.; Newton, B. Spatial variability of soil hydraulic conductivity along a tropical rainforest. Geoderma, v.108, p.79-90, 2002. https://doi. org/10.1016/S0016-7061(02)00122-2
- Song, N.; He, X.; Kuang, Y. Research hotspots and trends analysis of user experience: Knowledge maps visualization and theoretical framework construction. Frontiers in Psychology, v.13, p.1-20, 2022. https://doi.org/10.3389/fpsyg.2022.990663
- Souza, M. V.; Horbe, A. M. C.; Silva, B. C.; Peixoto, S. F.; Castro, R. T. Regolith LANDSAT-8/OLI and Hyperion/EO-1images classification in Midwest of Brazil. Journal of South American Earth Sciences, v.111, e103460, 2021. https://doi.org/10.1016/j. jsames.2021.103460
- Souza, T. D.; Pinto, A. A.; Silva, L. F. V.; Maciel, R. M. A.; Sosa-Gómez, D. R. Bibliometric analysis of global research on fungal Metarhizium rileyi based on Web of Science. Agronomy Journal, v. 115, p.96-107, 2022. https://doi.org/10.1002/ agj2.21203
- Tao, S.; Yang, D.; Zhang, L.; Yu, L.; Wang, Z.; Li, L.; Zhang, J.; Yao, R.; Huang. L.; Shao, M. Knowledge domain and emerging trends in diabetic cardiomyopathy: A scientometric review based on CiteSpace analysis. Frontiers in Cardiovascular Medicine, v.25, e891428, 2022. https://doi.org/10.3389/ fcvm.2022.89142
- Truckenbrodt, W.; Kotschoubey, B.; Schellmann, W. Composition and origin of the clay cover on North Brazilian laterites. Geologische Rundschau, v.80, p.591-610, 1991.
- Varajão, A. F. D. C.; Costa, G. M.; Varajão, C. A. C.; Meunier, J. D.; Colin, F. Iron-bearing phases in a peat-derived duricrust from Brazil. European Journal of Soil Science, v.58, p.1096-1106, 2007. https://doi.org/10.1111/j.1365-2389.2007.00891.x.
- Varajão, A. F. D. C.; Gilkes, R. J.; Hart, R. D. The relationships between kaolinite crystal properties and the origin of materials for a Brazilian kaolin deposit. Clays and Clay Minerals, v.49, p.44-59, 2001.
- Varajão, A. F. D. C.; Mateus, A. C. C.; Santos, M. C.; Varajão, C. A. C.; Oliveira, F. S.; Yvon, J. The cenozoic deposits of the ancient landscapes of Quadrilátero Ferrífero highlands, Southeastern Brazil: Sedimentation, pedogenesis and landscape evolution. Catena, v.195, p.104813, 2020. https://doi.org/10.1016/j. catena.2020.104813
- Varajão, C. A. C.; Colin, F.; Vieillard, P.; Melfi, A. J.; Nahon, D. Early weathering of palladium gold under lateritic conditions, Maquiné Mine, Minas Gerais, Brazil. Applied Geochemistry, v.15, p.245-263, 2000. https://doi.org/10.1016/S0883-2927(99)00038-4
- Vasconcelos, P. M.; Carmo, I. O. Calibrating denudation chronology through 40Ar/39 Ar weathering geochronology. Earth-Science Reviews, v.179, p.411-435, 2018. https://doi. org/10.1016/j.earscirev.2018.01.003
- Vieira, C. C.; Botelho, N. F.; Garnier, J. Geochemical and mineralogical characteristics of REEY occurrences in the Mocambo granitic Massif tin-bearing A-type granite, central Brazil, and its potential for ion-adsorption-type REEY mineralization. Ore Geology Reviews, v.105, p.467-486, 2019. https://doi.org/10.1016/j.oregeorev.2019.01.007

- Xie, P. Study of international anticancer research trends via co-word and document co-citation visualization analysis. Scientometrics, v.105, p.611-622, 2015. https://doi.org/10.1007/s11192-015-1689-0
- Xiong, L.; Bai, X.; Zhao, C.; Li, Y.; Tan, Q.; Luo, G.; Wu, L.; Chen, F.; Li, C.; Ran, C.; Xi, H.; Luo, X.; Chen, H.; Zhang, S.; Liu, M.; Gong, S.; Xiao, B.; Du, C.; Song, F. High-resolution data sets for global carbonate and silicate rock weathering carbon sinks and their change trends. Earth's Future, v.10, p.1-18, 2022. https://doi. org/10.1029/2022EF002746
- Zapata, A. M.; Botelho, N. F. Mineralogical and geochemical characterization of rare-earth occurrences in the Serra do Mendes massif, Goiás, Brazil. Journal of Geochemical Exploration, v.188, p.398-412, 2018.
- Zenero, M. D. O.; Silva, L. F. S.; Castilho, S. C. P.; Vidal, A.; Grimaldi, M.; Cooper, M. Characterization and classification of soils under forest and pasture in an agroextractivist project in eastern Amazonia. Revista Brasileira de Ciência do Solo, v.40, e0160165, 2016. https://doi.org/10.1590/18069657rbcs20160165
- Zhang, S.; Bai, X.; Zhao, C.; Tan, Q.; Luo, G.; Wang, J.; Li, Q.; Wu, L.; Chen, F.; Li, C.; Deng, Y.; Yang, Y.; Xi, H. Global CO<sub>2</sub> consumption by silicate rock chemical weathering: Its past and future. Earth's Future, v.9, p.1-20, 2021. https://doi.org/10.1029/2020EF001938
- Zhang, Y. M. S.; Chen, M. M. S.; Liu, C. M. S.; He, B. M. S.; Dang, H. B. S.; Li, J. M. S.; Chen, H.; Liang, Z. B. S. Global trends and research hotspots of stroke and magnetic resonance imaging: A bibliometric analysis. Medicine, v.51, e36545, 2023. https://doi. org/10.1097/MD.00000000036545